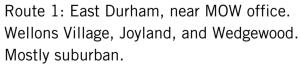


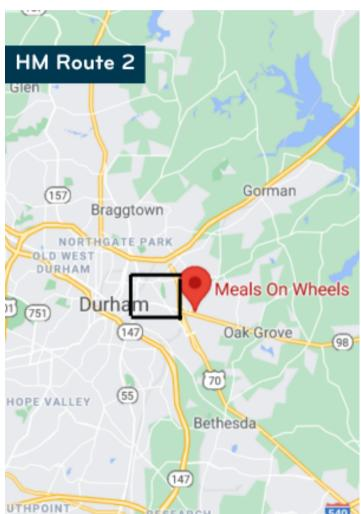
Boxes indicate the general area of the delivery route.

Boxes are not drawn to scale and the size of each shape is not related to the number of stops on each route.





Averages 6 miles. Nearby Routes: 2, 4, 5



Route 2: East of downtown, near MOW office. Golde Belt, Albright. N Alston Ave, Taylor St, Elizabeth St.

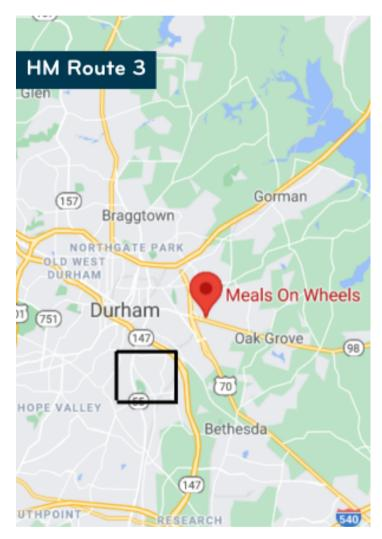
Averages 6 miles. Nearby Routes: 1, 3, 12

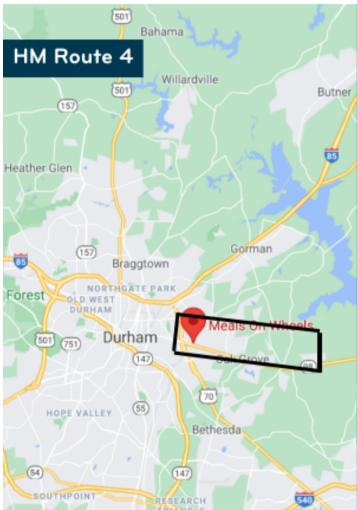
*The new hot meal routes average 15 stops, cover approximately 16 miles, and take under two hours to complete. Delivery route areas are subject to change as we accommodate a growing list of clients.



Boxes indicate the general area of the delivery route.

Boxes are not drawn to scale and the size of each shape is not related to the number of stops on each route.





Route 3: Central Durham, near NCCU campus, Hayti District, and Plum Street. Linwood Ave, Lawson St, Hope Ave.

Averages 10 miles.

Nearby Routes: 2, 12, 14, 18

Route 4: East Durham. Suburban houses. Chandler/Breedlove, Greysons Green, Ridgewood, Shaw Hills. Princess Anne Dr., Hadrian Dr., Wake Forest Hwy.

Averages 13 miles. Nearby Routes: 1, 5, 15

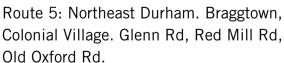
^{*}The new hot meal routes average 15 stops, cover approximately 16 miles, and take under two hours to complete. Delivery route areas are subject to change as we accommodate a growing list of clients.



Boxes indicate the general area of the delivery route.

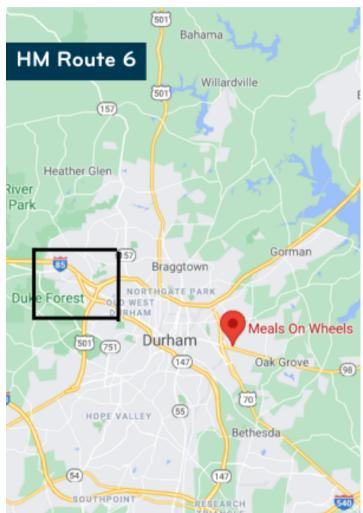
Boxes are not drawn to scale and the size of each shape is not related to the number of stops on each route.





Averages 16 miles.

Nearby Routes: 1, 4, 11, 17



Route 6: Northwest Durham. American Village and Bennett Place. American Dr, Constitution Dr.

Averages 12 miles.

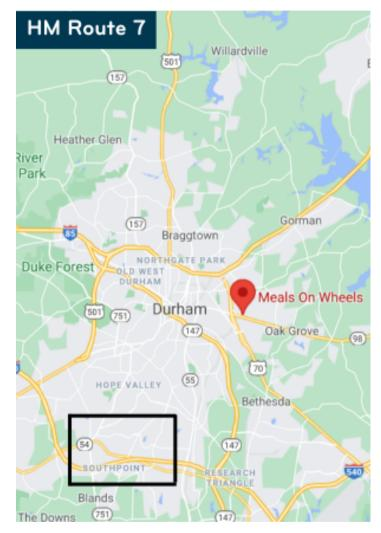
Nearby Routes: 10, 12, 16

^{*}The new hot meal routes average 15 stops, cover approximately 16 miles, and take under two hours to complete. Delivery route areas are subject to change as we accommodate a growing list of clients.



Boxes indicate the general area of the delivery route.

Boxes are not drawn to scale and the size of each shape is not related to the number of stops on each route.



Route 7: South Durham. Revere's Run Townhomes, Folkestone, Brandon Ridge, Crooked Creek. E. Woodcroft Pkwy, Windcrest Rd, Highgate Dr.

Averages 18 miles. Nearby Routes: 8, 13



Route 8: South Durham, 54/55 area. S Bend Drive, Kepley Rd.

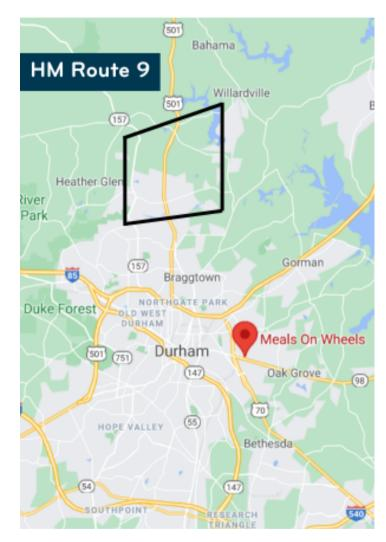
Averages 27 miles. Nearby Routes: 7, 15

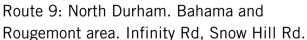
^{*}The new hot meal routes average 15 stops, cover approximately 16 miles, and take under two hours to complete. Delivery route areas are subject to change as we accommodate a growing list of clients.



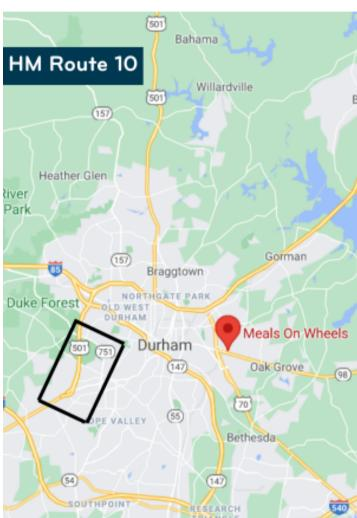
Boxes indicate the general area of the delivery route.

Boxes are not drawn to scale and the size of each shape is not related to the number of stops on each route.





Averages 22 miles. Nearby Routes: 11, 16



Route 10: West Durham near Hwy 501. Colony Park, Structure Park, Shannon Plaza.

Averages 17 miles.

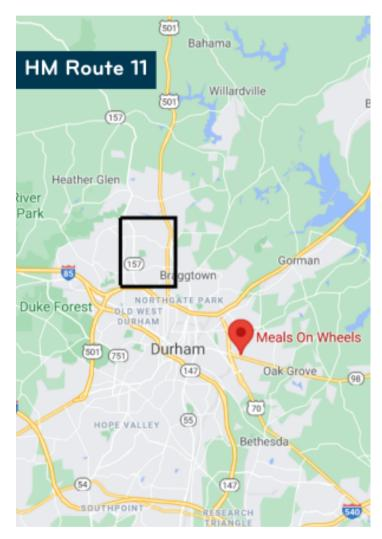
Nearby Routes: 6, 7, 12, 13

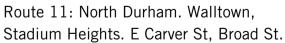
^{*}The new hot meal routes average 15 stops, cover approximately 16 miles, and take under two hours to complete. Delivery route areas are subject to change as we accommodate a growing list of clients.



Boxes indicate the general area of the delivery route.

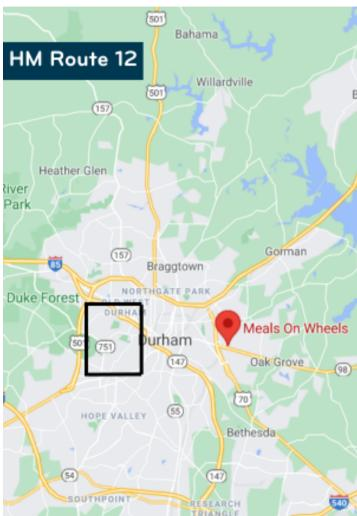
Boxes are not drawn to scale and the size of each shape is not related to the number of stops on each route.





Averages 12 miles.

Nearby Routes: 5, 9, 16



Route 12: Central West Durham. Lakewood Park, Tuscaloosa Lakewood, Morehead Hill. James St, Morehead Ave.

Averages 12 miles.

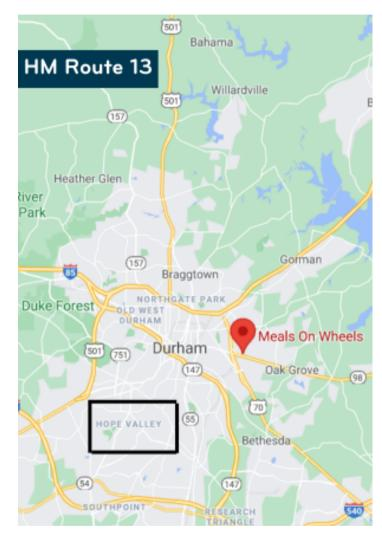
Nearby Routes: 2, 3, 10, 18

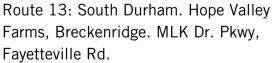
^{*}The new hot meal routes average 15 stops, cover approximately 16 miles, and take under two hours to complete. Delivery route areas are subject to change as we accommodate a growing list of clients.



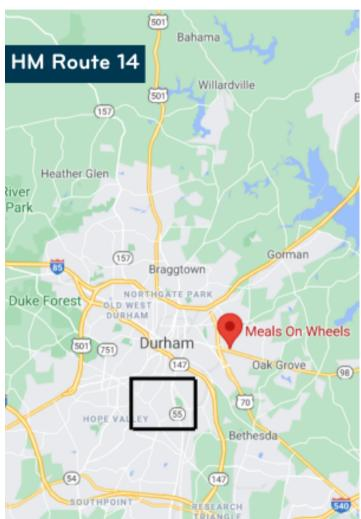
Boxes indicate the general area of the delivery route.

Boxes are not drawn to scale and the size of each shape is not related to the number of stops on each route.





Averages 16 miles. Nearby Routes: 7, 10, 14.



Route 14: South of downtown and NCCU. Hillside Park, Emory Woods. Fayetteville St.

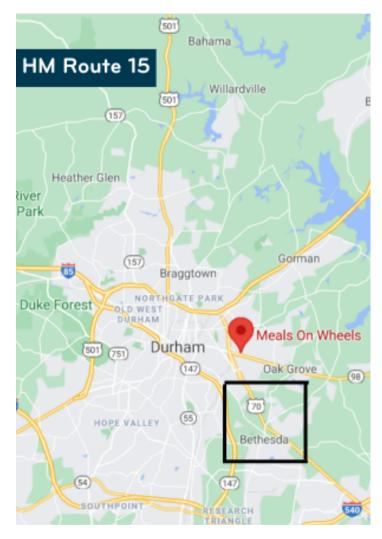
Averages 10 miles. Nearby Routes: 3, 13, 18

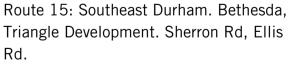
^{*}The new hot meal routes average 15 stops, cover approximately 16 miles, and take under two hours to complete. Delivery route areas are subject to change as we accommodate a growing list of clients.



Boxes indicate the general area of the delivery route.

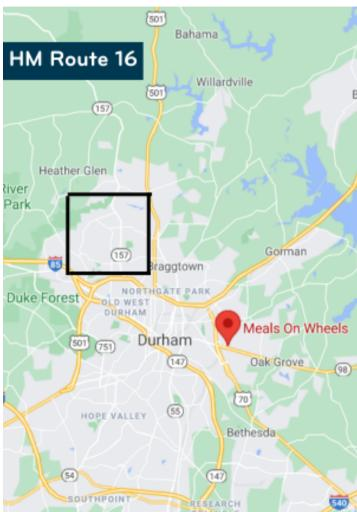
Boxes are not drawn to scale and the size of each shape is not related to the number of stops on each route.





Averages 23 miles.

Nearby Routes: 3, 4, 7, 8, 14



Route 16: Northwest Durham, south of the Eno River. Crosdaile Farm Pkwy, Cole Mill Rd, Broad St.

Averages 21 miles.

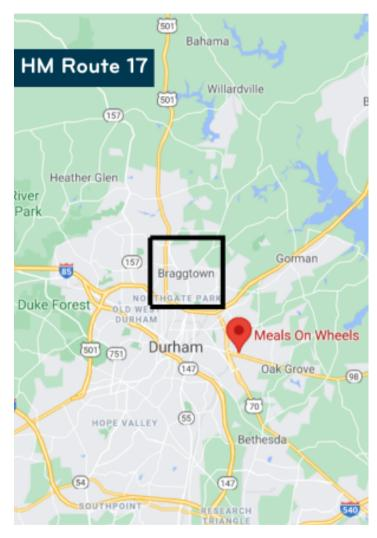
Nearby Routes: 5, 6, 9, 11, 17

^{*}The new hot meal routes average 15 stops, cover approximately 16 miles, and take under two hours to complete. Delivery route areas are subject to change as we accommodate a growing list of clients.



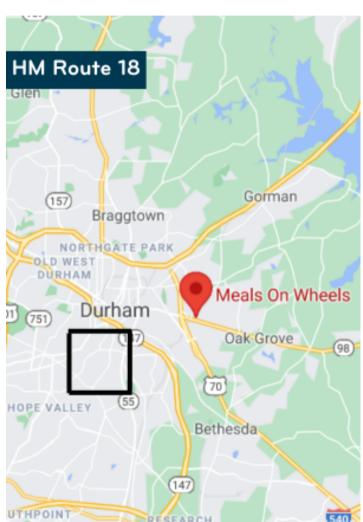
Boxes indicate the general area of the delivery route.

Boxes are not drawn to scale and the size of each shape is not related to the number of stops on each route.



Route 17: North Durham. Braggtown, Colonial Village.

Averages 11 miles. Nearby Routes: 5, 16



Route 18: Central Durham, near NCCU campus and Hillside Park.

Averages 11 miles. Nearby Routes: 3, 12, 14

^{*}The new hot meal routes average 15 stops, cover approximately 16 miles, and take under two hours to complete. Delivery route areas are subject to change as we accommodate a growing list of clients.