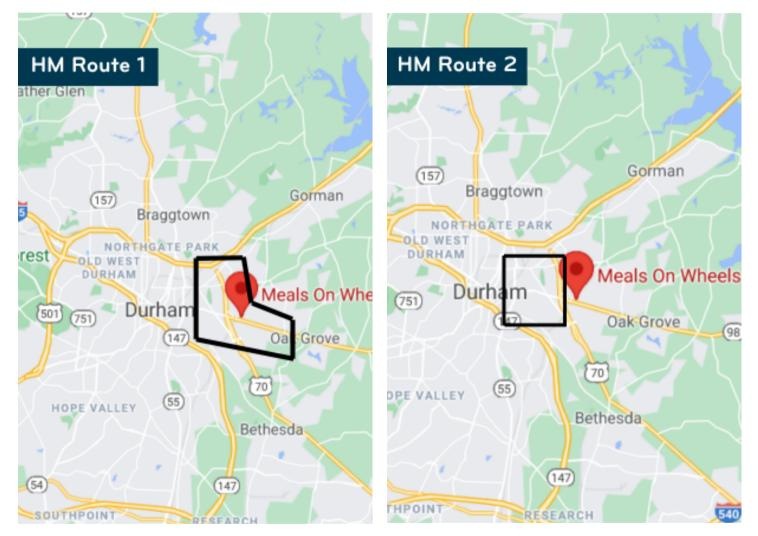


Boxes indicate the general area of the delivery route.

Boxes are not drawn to scale and the size of each shape is not related to the number of stops on each route.



Route 1: East Durham, near MOW office. Wellons Village, Joyland, and Wedgewood. Mostly suburban.

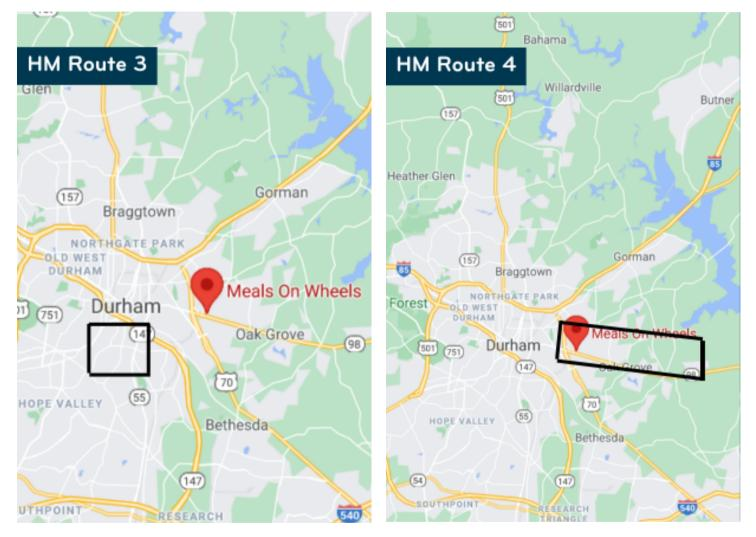
Averages 6 miles. Nearby Routes: 2, 4, 5 Route 2: East of downtown, near MOW office. Golde Belt, Albright. N Alston Ave, Taylor St, Elizabeth St.

Averages 6 miles. Nearby Routes: 1, 3, 12



Boxes indicate the general area of the delivery route.

Boxes are not drawn to scale and the size of each shape is not related to the number of stops on each route.



Route 3: Central Durham, near NCCU campus, Hayti District, and Plum Street. Linwood Ave, Lawson St, Hope Ave.

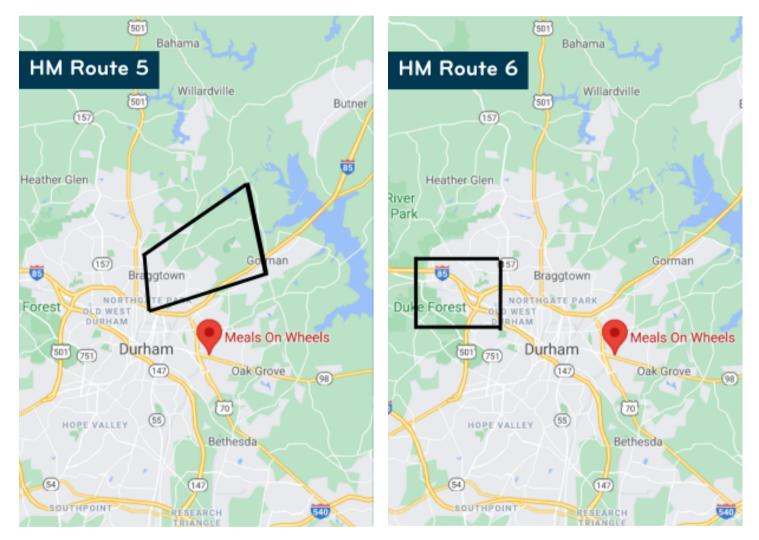
Averages 10 miles. Nearby Routes: 2, 14, 12 Route 4: East Durham. Suburban houses. Chandler/Breedlove, Greysons Green, Ridgewood, Shaw Hills. Princess Anne Dr., Hadrian Dr, Wake Forest Hwy.

Averages 13 miles. Nearby Routes: 1, 5, 15



Boxes indicate the general area of the delivery route.

Boxes are not drawn to scale and the size of each shape is not related to the number of stops on each route.



Route 5: Northeast Durham. Braggtown, Colonial Village. Glenn Rd, Red Mill Rd, Old Oxford Rd.

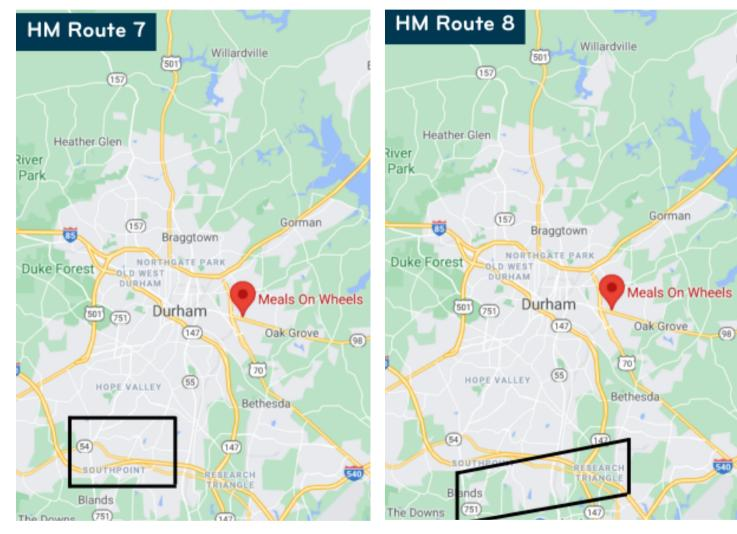
Averages 16 miles. Nearby Routes: 1, 4, 11 Route 6: Northwest Durham. American Village and Bennett Place. American Dr, Constitution Dr.

Averages 12 miles. Nearby Routes: 16, 10, 12.



Boxes indicate the general area of the delivery route.

Boxes are not drawn to scale and the size of each shape is not related to the number of stops on each route.



Route 7: South Durham. Revere's Run Townhomes, Folkestone, Brandon Ridge, Crooked Creek. E. Woodcroft Pkwy, Windcrest Rd, Highgate Dr. Route 8: South Durham, 54/55 area. S Bend Drive, Kepley Rd.

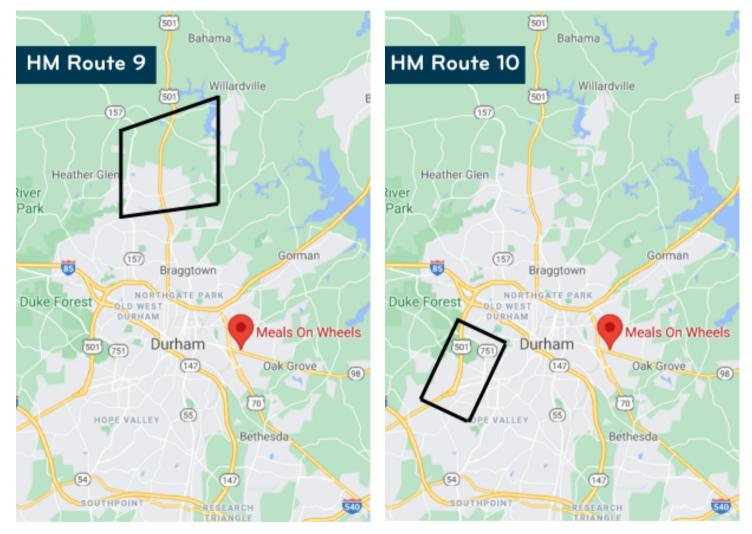
Averages 27 miles. Nearby Routes: 7, 15

Averages 18 miles. Nearby Routes: 8, 13.



Boxes indicate the general area of the delivery route.

Boxes are not drawn to scale and the size of each shape is not related to the number of stops on each route.



Route 9: North Durham. Bahama and Rougemont area. Infinity Rd, Snow Hill Rd.

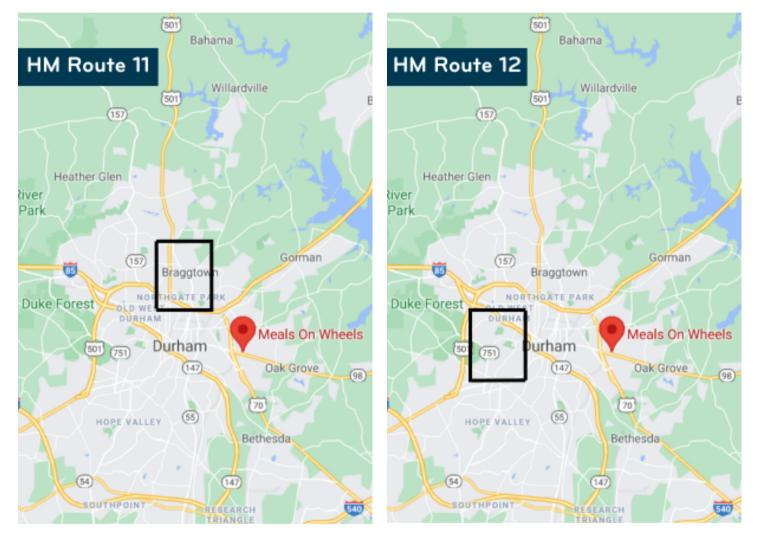
Averages 22 miles. Nearby Routes: 11, 16. Route 10: West Durham near Hwy 501. Colony Park, Structure Park, Shannon Plaza.

Averages 17 miles. Nearby Routes: 6, 7, 12, 13.



Boxes indicate the general area of the delivery route.

Boxes are not drawn to scale and the size of each shape is not related to the number of stops on each route.



Route 11: North Durham. Walltown, Stadium Heights. E Carver St, Broad St.

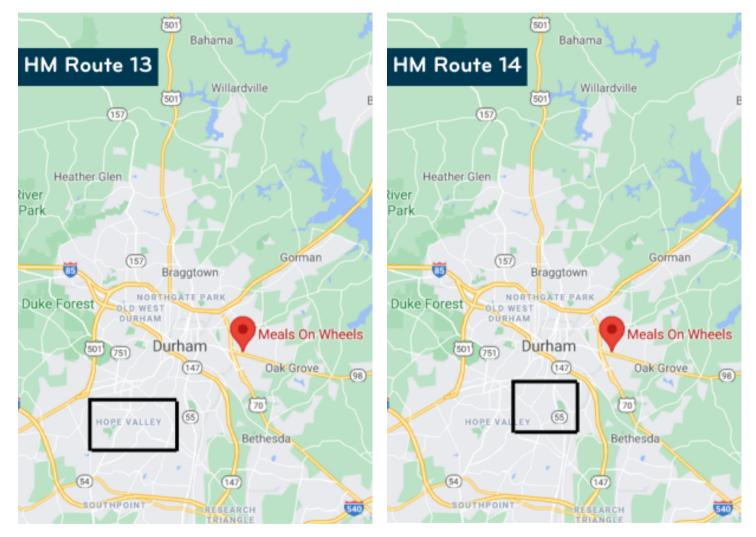
Averages 12 miles. Nearby Routes: 5, 9, 16. Route 12: Central West Durham. Lakewood Park, Tuscaloosa Lakewood, Morehead Hill. James St, Morehead Ave.

Averages 12 miles. Nearby Routes: 2, 3, 10.



Boxes indicate the general area of the delivery route.

Boxes are not drawn to scale and the size of each shape is not related to the number of stops on each route.



Route 13: South Durham. Hope Valley Farms, Breckenridge. MLK Dr. Pkwy, Fayetteville Rd.

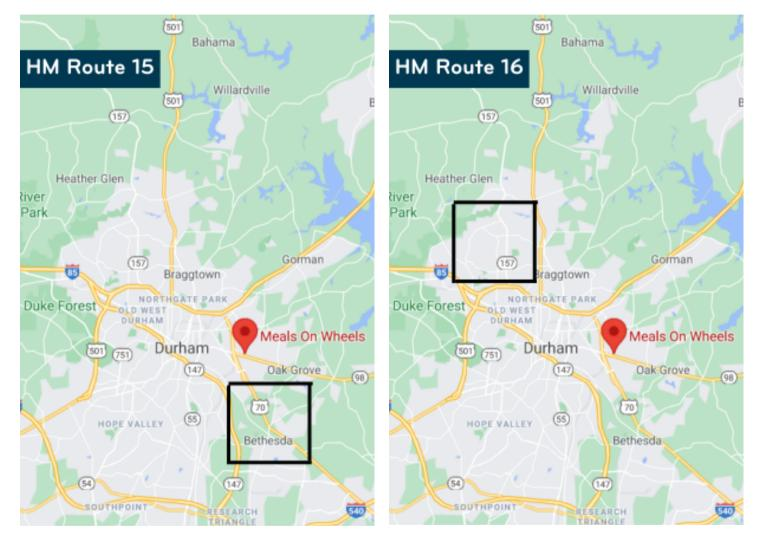
Averages 16 miles. Nearby Routes: 7, 10, 14. Route 14: South of downtown and NCCU. Hillside Park, Emory Woods. Fayetteville St.

Averages 10 miles. Nearby Routes: 3, 13.



Boxes indicate the general area of the delivery route.

Boxes are not drawn to scale and the size of each shape is not related to the number of stops on each route.



Route 15: Southeast Durham. Bethesda, Triangle Development. Sherron Rd, Ellis Rd.

Averages 23 miles. Nearby Routes: 7, 8, 4, 3, 14. Route 16: Northwest Durham, south of the Eno River. Crosdaile Farm Pkwy, Cole Mill Rd, Broad St.

Averages 21 miles. Nearby Routes: 9, 6, 5, 11